

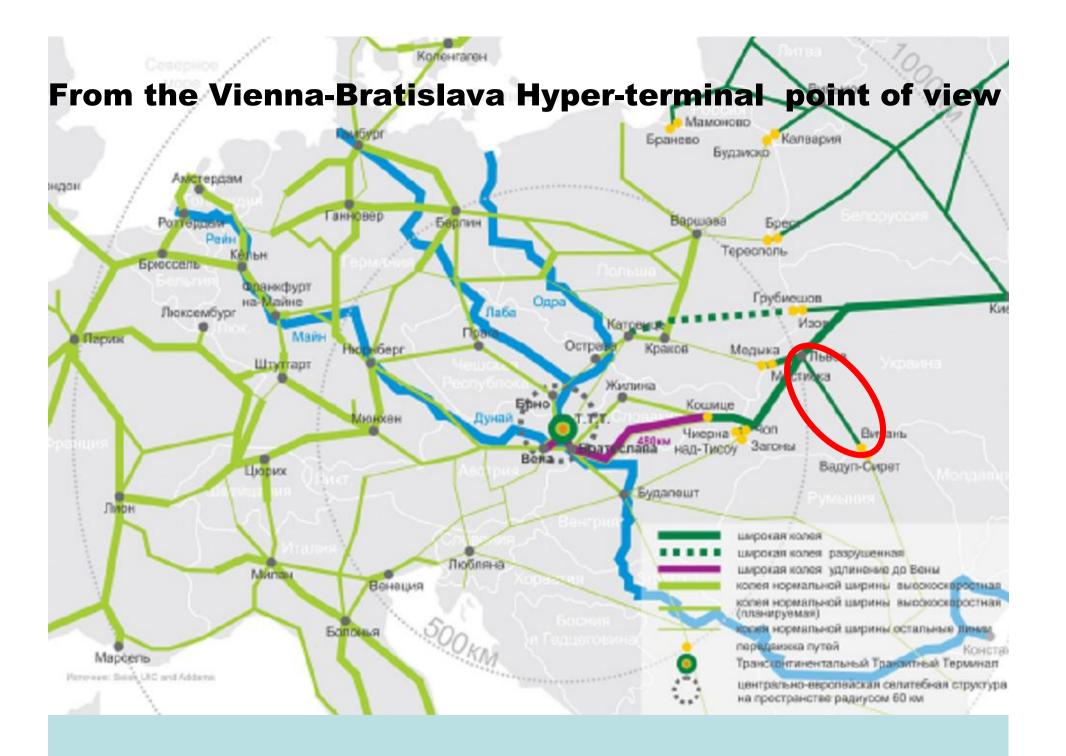
# Ukrainian proposals to Protocol on Sustainable Transport and Infrastructure to the

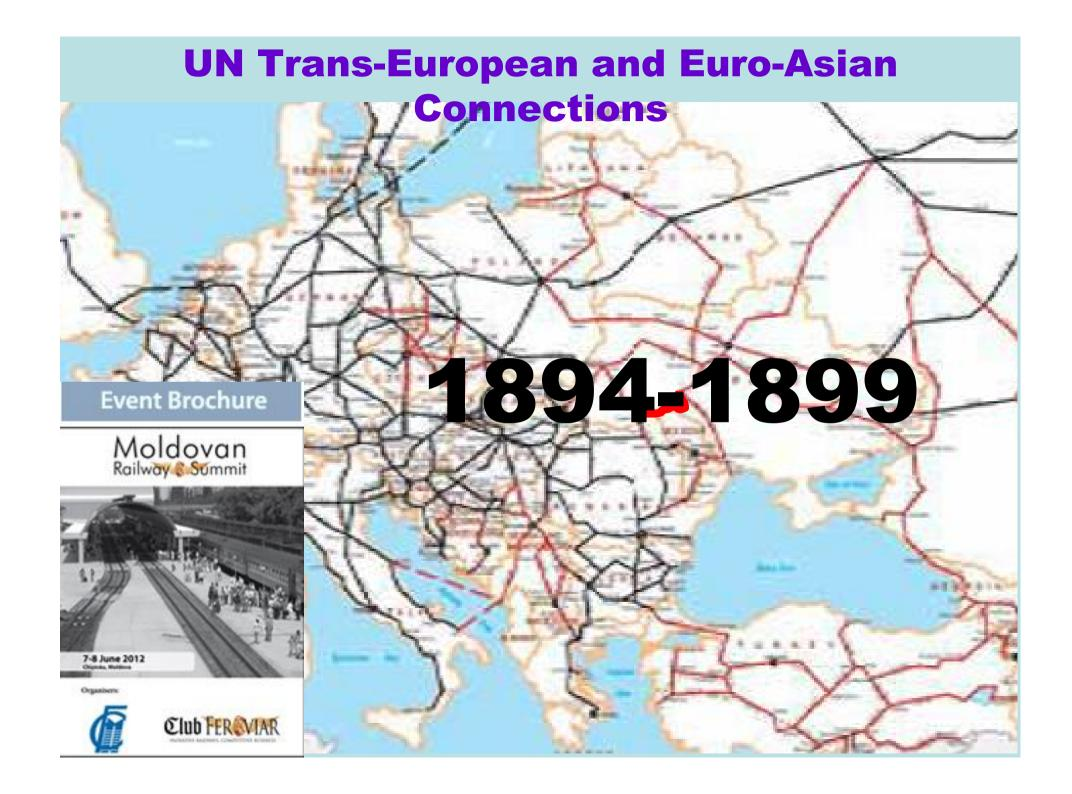


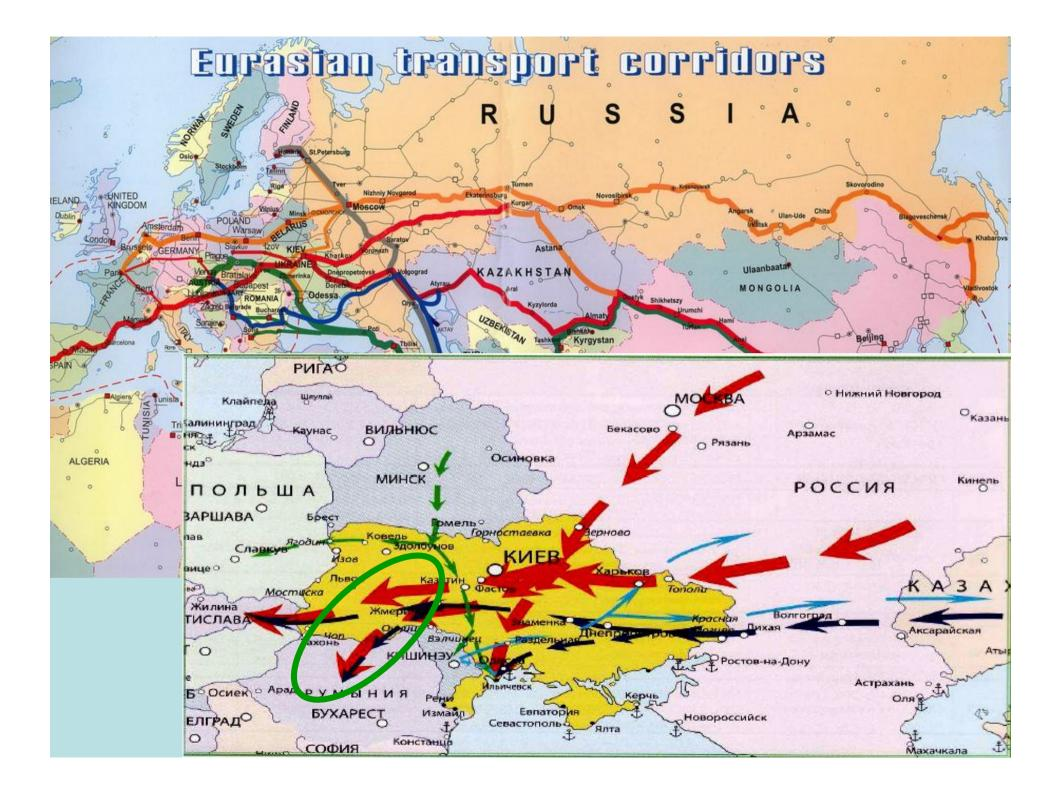
Dr. Zinoviy S.Broyde zinoviy.broyde@gmail.com +38-050-5128698



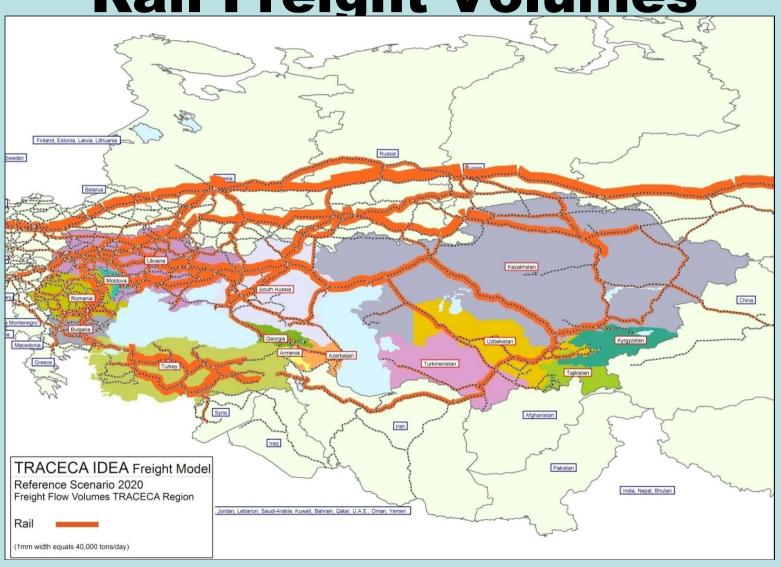


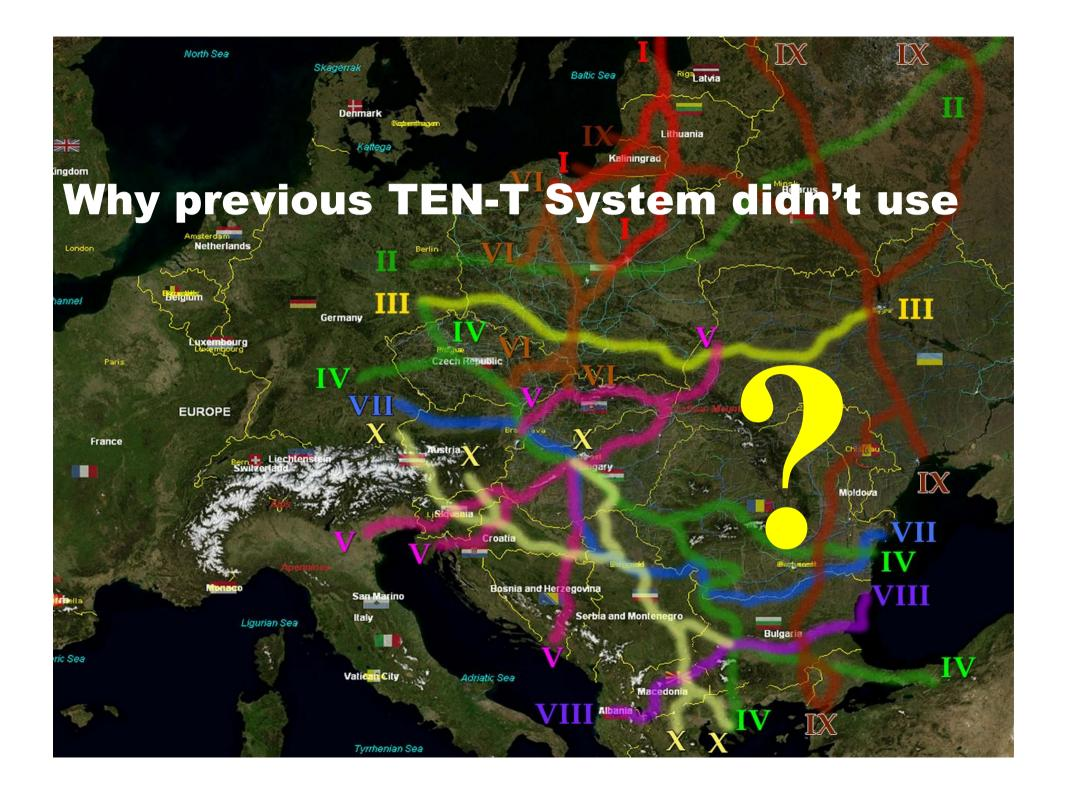


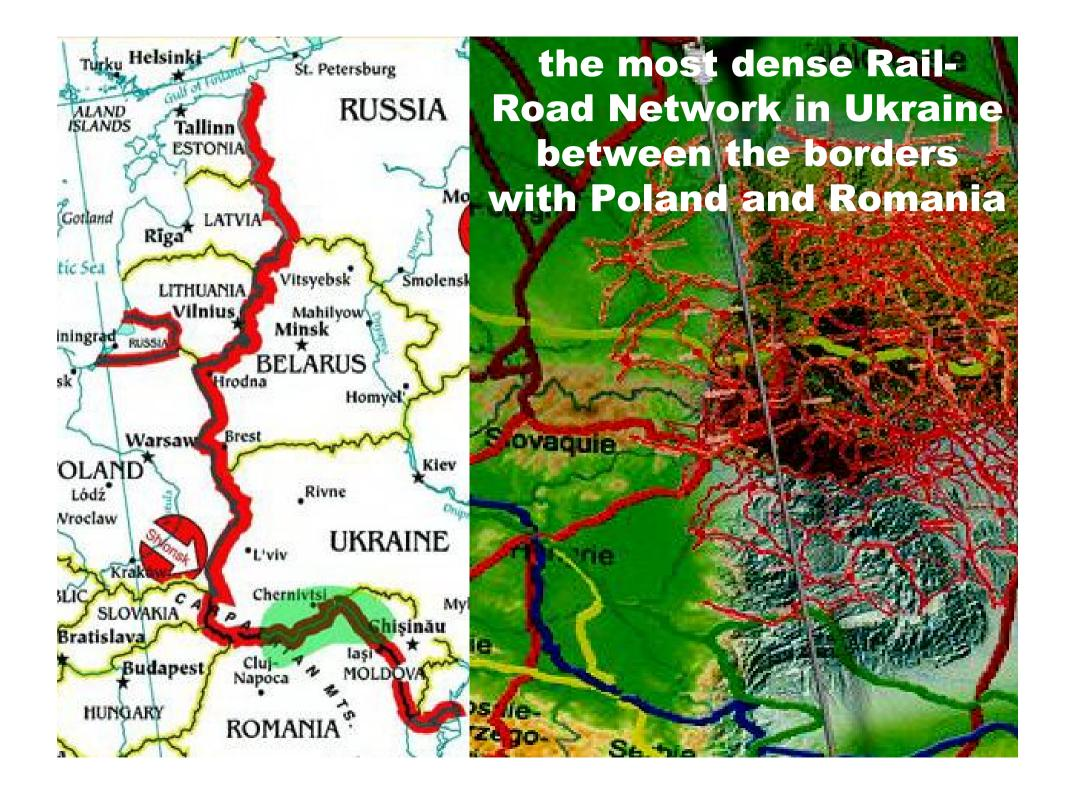




## Reference Scenario 2020 – Rail Freight Volumes



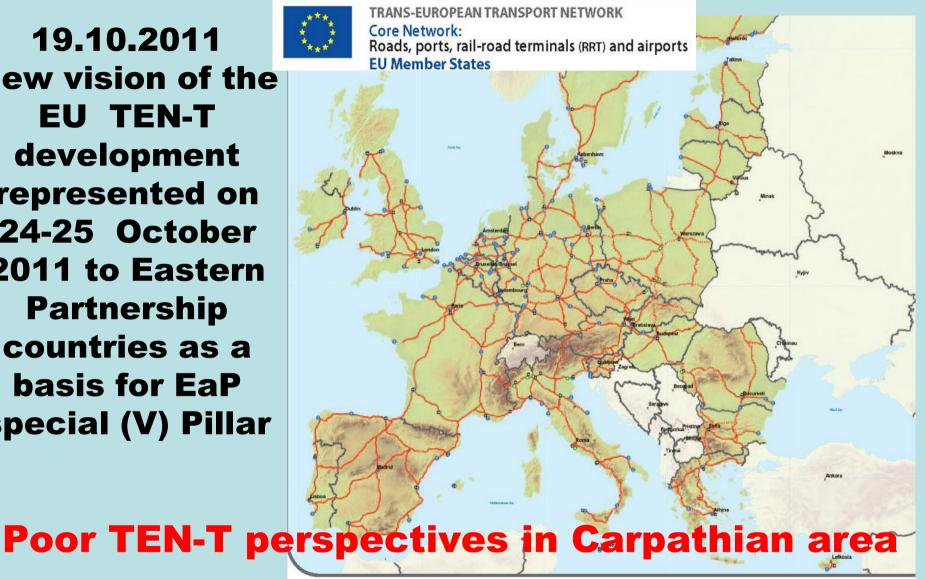




### http://ec.europa.eu/transport/infrastructure/connecting/doc/revision/annexe-i-vol03.pdf

Road/Completed Road / To be upgraded Road / Planned

19.10.2011 **New vision of the EU TEN-T** development represented on 24-25 October 2011 to Eastern **Partnership** countries as a basis for EaP special (V) Pillar



Airports



### **EUROPEAN COMMISSION**

Brussels, 19.10.2011 COM(2011) 676/2

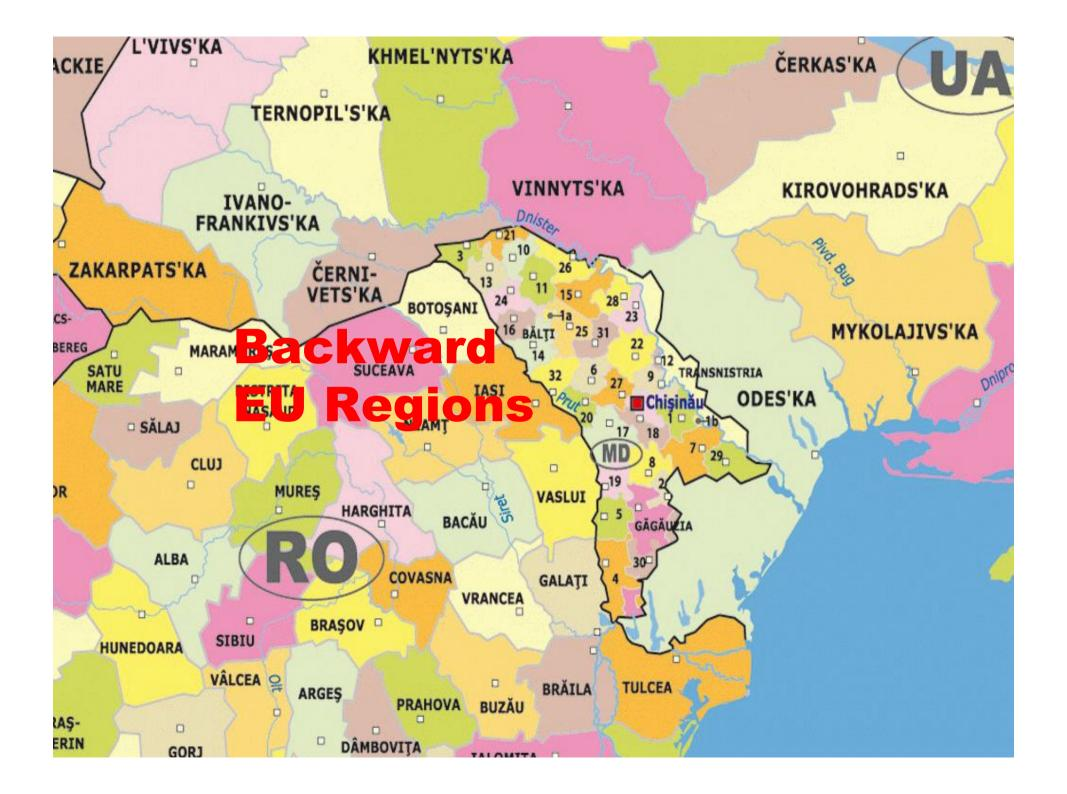
### COMMUNICATION FROM THE COMMISSION TO THE EUROPEAN PARLIAMENT, THE COUNCIL, THE EUROPEAN COURT OF JUSTICE, THE COURT OF AUDITORS, THE EUROPEAN INVESTMENT BANK, THE EUROPEAN ECONOMIC AND SOCIAL COMMITTEE AND TO THE COMMITTEE OF THE REGIONS

A growth package for integrated European infrastructures

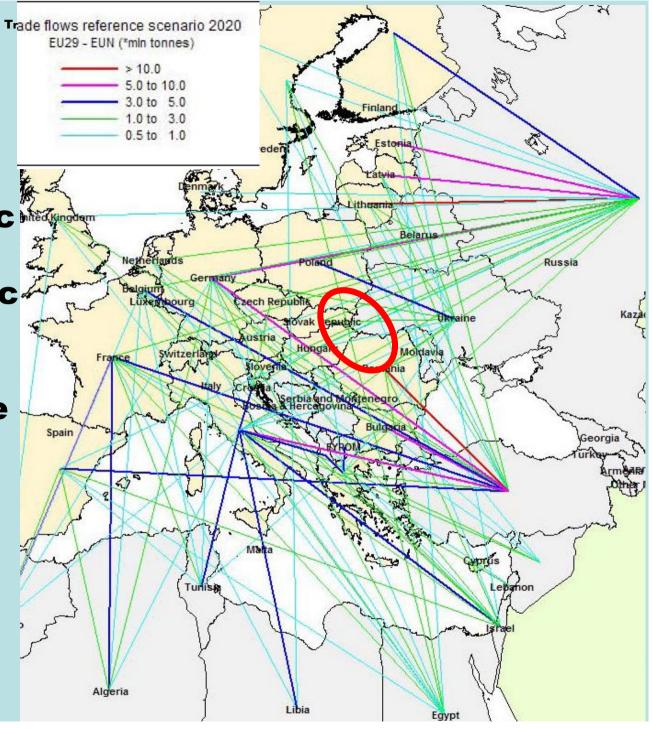
3. Connecting Europe Facility (CEF) –a common infrastructure funding instrument

Building on the experiences and lessons learned under the existing TEN policy framework, the Commission is now proposing a new "European infrastructure package" (EIP) based on the "Connecting Europe Facility" which will be the common financing instrument for trans-European networks, creates the framework within which the sector-specific policy guidelines presented above will apply. As some of the infrastructure projects of Union interest might need to pass through pre-accession, neighbourhood and other third countries, the CEF may support where appropriate projects of common interest in order to connect the trans-European networks with infrastructure networks of these countries.

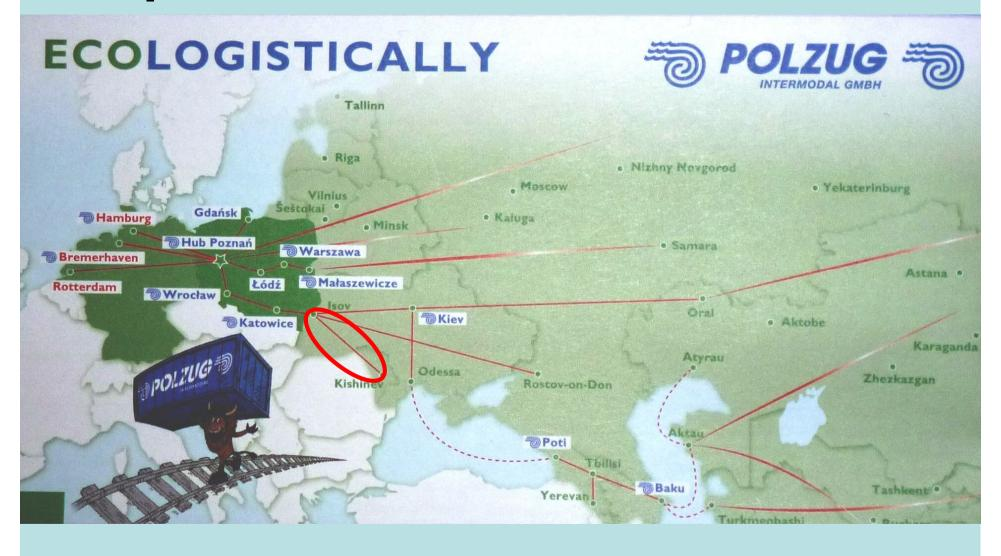
### New challenge for



**Relationships** with neighbouring countries Source: Scenarios, traffic forecasts and analysis of traffic flows including countries neighbouring the **European Union. NEA** transport research. Dec 2005



### **Example of Polish - Moldavian connection**



Romanian-Ukrainian dialog should be on great projects, in particular on networks for Oil and Gas transporting, Energy Systems integration, modernisation and widening of communications - roads, highways, railways, especially in context of co-operation with neighbour Poland and Russian **Federation** 

(President of Romania "Governmental Courier" (Kiev) 19.09.2002

### The World Bank

INTERNATIONAL BANK FOR RECONSTRUCTION AND DEVELOPMENT INTERNATIONAL DEVELOPMENT ASSOCIATION REGIONAL OFFICE FOR UKRAINE, BELARUS AND MOLDOVA

2 Lysenka Str. Kyiv 01034 Ukraine (380-44) 490-6671 (380-44) 490-6672 (380-44) 490-6673

April 22, 2003

Re: Commission of the Cabinet of Ministers of Ukraine No. 2549 dated March 13<sup>th</sup>, 2003 pertaining to Regional Development Pilot Project

Thank you very much for your letter of March 26, 2003 and your valuable inputs into the dialogue between the World Bank and the Government of Ukraine on the Country Assistance Strategy (CAS) for 2004-2007: European Choice. Let me assure you that the World Bank considers the issues of regional development and reducing regional imbalances as a high priority in our future cooperation with the Government of Ukraine. At the moment, we are still in the process of identifying the most important areas of our intervention and support pertaining to balanced regional development. Your comments will be used in our further consultations with the Government.

I was very much impressed with a comprehensive list of pilot projects on the basis of Chernivtsi Oblast and "Verkhniy Prut" Euroregion and consider them as a good start for promoting integration of Ukraine into European infrastructure networks and promoting trans-boundary cooperation. The World Bank will be working on the issues of regional development under the new CAS, and once we identify the areas for our cooperation with the Ukrainian Government in more detail, we would be happy to further discuss your proposals.

Luca Barbone Director

Ukraine, Belarus and Moldova Europe and Central Asia

### Minuta încheiată azi 15/02/2007 cu ocazia reuniunii Consiliului Euroregiunii Prutul de Sus - Botos

- 1. In conformitate cu prioritătile programelor de vecinătate sp Uniunea Europeana va fi initiat un proiect comun cu participarea europeni si ai Ucrainei referitor la formarea unui sistem opti punctele de trecere ale granitelor, acesta urmând să includă si studiu tehnico-economice ale perspectivelor dezvoltării tranzitulu și călători transeuropean și local între Cernăuți si Suceava.
- 2. Reunirea eforturilor membrilor euroregiunii Prutul de Sus pentru sprijinului politic și financiar al acestor inițiative de către gu parlamentele tărilor noastre.
- 3. Organizarea unei reuniuni internaționale sub egida Inițiativ Europene pentru asigurarea sprijinului international în vederea IX, IV, VII si X pe un traseu ce va avea un punct de pornire la Bucharest on 30-31 October 2007. Cernăuți și un altul la Chișinău către Iași care va străbate România Muntenegru până la Marea Adriatică.

Chaciece

Euroregiunea "Prutul de Sus"

Gavril Mârza - Președintele CJ Suceava

Volodomir Culis - Şef Administrația Regională de Stat Cernăuți

Victor Cerevati - Presedinte al Consiliului Raional Briceni

MTCT

Cristian Dumitrescu - Consilier

CN ADNR SA

Iuga Mihai - Director Tehnic

Liviu Mirea - Sef serviciu

CNCF CFR SA

Eduard Spiță - Şef Divizie Tehnică



### II CEI – Bukovina Workshop "Sustainable Development of Transport System in zone of the new EU eastern border"

Chernivtsi (Ukraine) – Suceava (Romania), 15 -16 November 2007

### FINAL CONCLUSIONS

The CEI Workshop was held on 15 – 16 November 2007 in Bukovina (Euroregion "Upper Prut") under the support of Chernivtsi (Ukraine), and Suceava (Romania) Regional Authorities, Ukrainian and Romanian Governments.

The Regions should take actions by themselves to develop transport infrastructure in their own territories, based on approved EU standards and principle of subsidiarity. CEI Workshop stemmed from peculiar geopolitical status of Bukovina located on a crossroad between the path "from Varangians to Greeks", bypassing Carpathians, and the "Silk Way" through them. For many centuries it was the shortest & safest way projectelor de transport, în special transfrontalier. În cadrul acest from the Baltic and East to Mediterranean and Black Seas. It corresponds to the CEI internationale sub egida ICE să fie promovat un studiu de pre- Plan of Action pertaining to Promotion of Landbridges Connections as well as to pentru interconectarea retelelor de transport între coridoarele Pa handling of the first meeting of Ukrainian-Romanian Presidental Commission held in

> Representatives of 8 CEI Member States: Albania, Austria, Bulgaria, Italy, Moldova, Poland, Romania and Ukraine, CEI Executive Secretariat and Alpine Convention Coordination Unit have discussed on this Workshop:

- ✓ Nowadays Challenges and Perspectives of Transit Potential and Transport along and across the EU States border with Eastern Neighbours (North-South and East-West)
- Further development of Border Infrastructure in Conformity with the Demands of Realization of Transit Potential of the Regions
- Local Transfrontier Transit and Spatial Development
- Sustainable Transfrontier Development in the light of the Trans-European Transit Potential: First lessons of collaboration between the Carpathian and Alpine Conventions

During the Workshop the participants have expressed the following main opinions:

- the necessity to encourage political commitment of local self-government and central authorities as well as closer collaboration between current ENPI, EGTC and Carpathian Convention to harmonise Trans-European and Local Communications, Cargo and Energy Transit and Border Infrastructure Modernisation accordingly to Sustainable Spatial & Socio-Economic Development provisions;
- they welcomed the initiative of Ukrainian and Romanian Regions supported by their States on linking local regional transport networks to European Corridors in line with Concept of European Transport Axes, which enable the definition of additional links thus facilitating the transit flows.

European Commission > Regional Policy > Territorial Cooperation > Danube Strategy

The Policy | The Means | In Your Country | Success Stories | Information Sources

### EU Strategy for the Danube Region

### EU Strategy for the Danube Region

Events

Public Consultation

Priority areas

Documents

Audiovisual

Press

Teams & Contact

Sources of Funding

Programmes

Frequently Asked Questions

Maps

Newsletter

Territorial Cooperation

Strategy for Baltic Sea. Region

Consultation -Danube Region

### Priority areas

### Larger objectives of the Strategy have been indentified as Priority Areas q identifizierten beide Seiten:

Bosnia and Herzegovina and Montenegro can also be involved as appropriat

Further information will follow.

### Connecting the Danube Region

- To improve mobility and multimodality
  - Inland waterway

Austria Romania

Rail, road and air

Slovenia Serbia

(Interest: Ukraine)

- To encourage more sustainable energy
  - Hungary
  - Czech Republic
- To promote culture and tourism, people to people a
  - Bulgaria
  - Romania

### Protecting the Environment in the Danube Region

- To restore and maintain the quality of waters
  - Hungary
  - Slovakia
- To manage environmental risks

### Protokoli

### der Österreichisch-Ukrainischen Gemischten Kommission für die bilateralen Handels- und Wirtschaftsbeziehungen

Die elfte Tagung der Österreichisch-Ukrainischen Gemischten Kommission für die bilateralen Handels- und Wirtschaftsbeziehungen, die mit Artikel 12 des "Abkommen zwischen der Republik Österreich und der Ukraine über die bilateralen Handels- und Wirtschaftsbeziehungen vom 31. August 1993" errichtet wurde, fand am 24. April 2012 in Kiew statt.

### 4.7. Infrastruktur

Beide Seiten konstatierten eine positive Entwicklungsdynamik der österreichisch-ukrainischen Zusammenarbeit im Verkehrsbereich.

### 4.9. Interregionale Zusammenarbeit

Als grundlegende Richtungen der interregionalen Zusammenarbeit ators.

- Pflege der seit 2001 bestehenden partnerschaftlichen Beziehungen zwischen dem Bundesland Kärnten und der Tschernowitzer Oblast:
- Zusammenwirken bei Schlüsselaspekten der Karpaten- und Alpenkonvention:

### Beziehungen EU-Ukraine

Beide Seiten betonten den Nutzen der Zusammenarbeit im Rahmen von Twinning-Partnerschaften als Instrument der Annäherung der Ukraine an Rechtsstandards und Praxis der EU.

Beide Seiten unterstrichen die Notwendigkeit einer aktiven Zusammenarbeit bei der Umsetzung der EU-Strategie für den Donauraum.

Die ukrainische Seite ersuchte um Unterstützung bei den von ihr initiierten Projektyorschlägen im Rahmen der Elf Prioritäten der Strategie, insbesondere in den Bereichen Verkehr, Tourismus und Umweltschutz.

Die österreichische Seite nahm das ukrainische Ersuchen zur Kenntnis und regt an, konkrete ukrainische Vorschläge zur Zusammenarbeit in die jeweilig themenspezifischen Steering Groups zur weiteren Erörterung einzubringen. welche gemäß den Elf Prioritätenfelder (PAs) der Donauraumstrategie ins Leben gerufen wurden.

Geschehen zu Kiew, am 24. April 2012, in zwei Urschriften, jeweils in deutscher und ukrainischer Sprache, wobei beide Texte in gleicher Weise authentisch sind.

Für die Österreichische Seite

Bernadette M. GIERLINGER

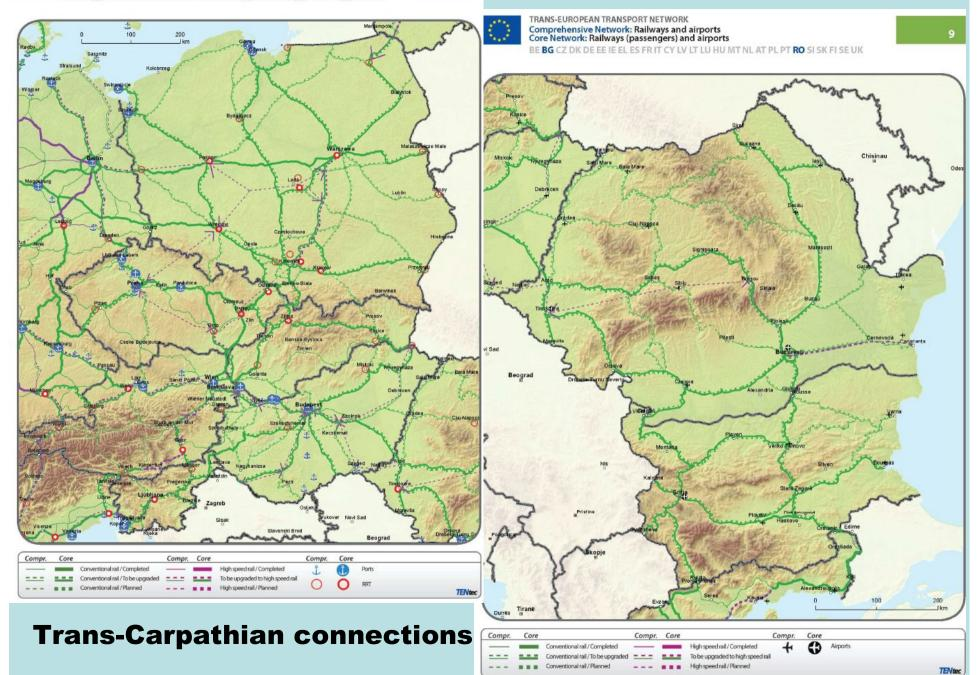
Vizeministerin für Außenwirtschaftspolitik und Europäische Integration im Bundesministerium für Wirtschaft, Familie und Jugend der Republik Österreich

Für die Ukrainische Seite

Vizeminister für

Wirtschaftsentwicklung und Handel der Ukraine

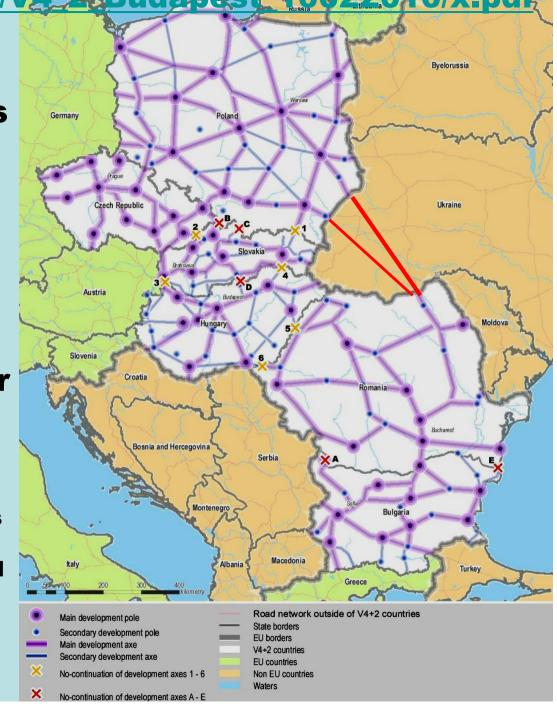
### Ukrainian "white spot" on EU TEN-T

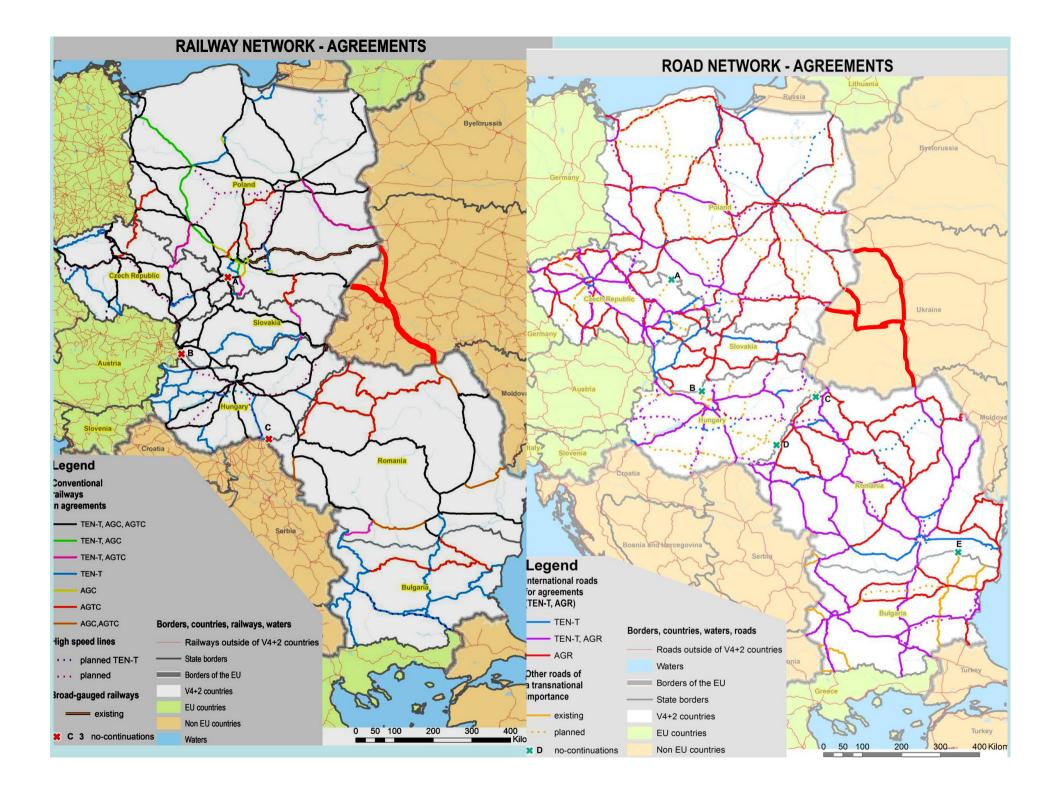


http://zam.uur.cz/Vesely/V4\_26Budapest\_10022010/x.pdf

**Delineation of** development poles and development axes on the territory of V4+2 countries based on the analysis of the national spatial development documents + identified cross-border no-continuations of development axes

Common spatial development document of the V4 + 2 countries Submitted to: Meeting of Ministers responsible for regional development of the Visegrad Group countries, Bulgaria and Romania (Budapest, Hungary, 29th of March, 2010)







Mobility апфжассеssibility along апфжас Danube, which should be provided through actual transformation of European network of до Прем'ср-міністра України М.Я.Азарова

TEN-T Corridors нассовніно України М.Я.Азарова

1. Включити до позиційного документа «Бачення Україною Стратегії ЄС the Major Trans European Trai пропозиції до Балтійської стратегії та Східного партнерства. transportation in Europeiand neighbouri regions" роб за рахуток коштів Спільних отраційних програм «Польща-Білорусьinfrastructure on the basis of sustainable development has not only bring economic benefits, but also guarantee the protection of the Environment in the Izone rof к trans р нівецької European а transport обласної державної обласної державної обласної державної обласної державної обласної державної 7, 7 and 9, which are crossing both the Danube Basin area and the territory of Ukraine.



Joint Operational Programme Romania-Ukraine-Republic of Moldova 2007-2013 Programme area and the eligible Khmel'nyts'ka \*Chmel'nyc'kyj tools of Ivarie-Erankivs'k Vinnyts'ka **ENPI Neighbour**hood **Programs** 2007-2013 Legend Duane Railroad Duane Braila Eligible area Adjoining eligible area 50,000100,000 200,000 300,000 400,000

### Joint Operational Programme Romania-Ukraine-Moldova 2007-2013

### 6.1 Priority 1: Towards a more competitive border economy

The aim of the Priority 1 is to improve the economic performance of the border area through the diversification and modernisation in a sustainable manner, of the border economy.

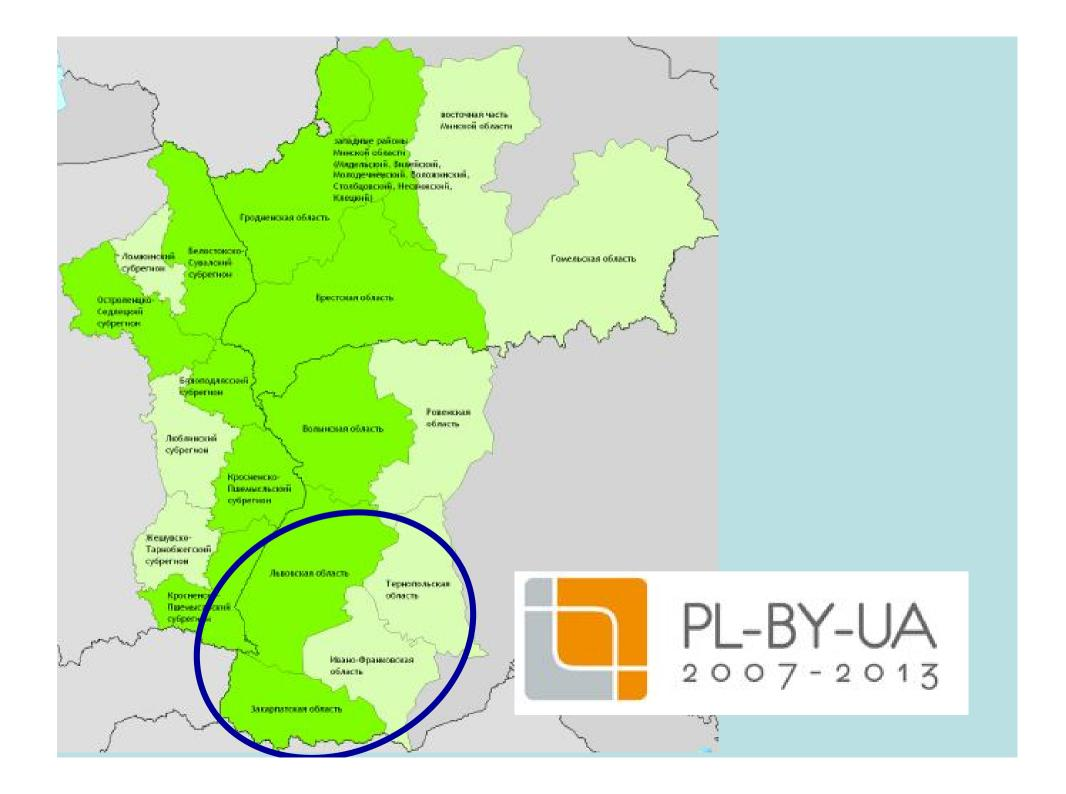
The most urgent needs of the area identified by the analysis and addressed by this Priority are

 to improve the region's infrastructure through modernisation of transport and energy networks which suffer from a lack of investment and are key aspects to a competitive economy

which result should become a number of "projects clearly influencing the field of transport and border crossing infrastructure", as well as of "tools/methods/solutions developed/tested aiming at increase of capacity and or interoperability of different transport networks"



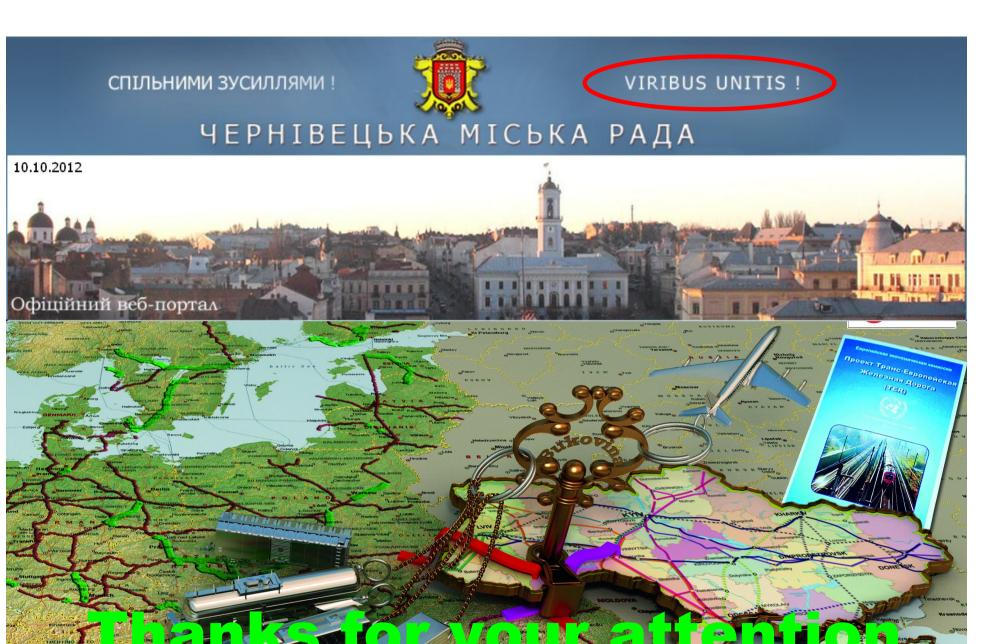






## Protocol on advance of Carpathian Transport Systems(incl. communications network, infrastructure and traffic management) as key issue for Sustainable Socio-Economic & Spatial Development through Synergy of:

- Approaches: Carpathian/Alpine, EIP, Socio-Economic, Spatial, Energy, Environmental (SEA), Emergency/Risks;
- **Policies:** macro-regional, cohesion, neighbourhood, environmental, CEMAT...
- Toolkits of EU Structural, CEF, ENPI/EaP(NIF), EEA, UNEP, UNECE PAP and TEM/TER, Vyshegrad...
- > National Strategies



THE STATE OF THE S